Fish Assemblage Structure of Two Contrasting Stream Catchments of the Mahaweli River Basin in Sri Lanka: Hallmarks of Human Exploitation and Implications for Conservation

Jayakody A. Sumith^{*,1,3}, Kelly R. Munkittrick¹ and N. Athukorale²

¹Canadian Rivers Institute and Department of Biology, University of New Brunswick, P.O. Box 5050, Saint John, New Brunswick, E2L 4L5, Canada

²Institute of Fundamental Studies, Hanthana Road, Kandy 20000, Sri Lanka

³Permanent Address: Office of the Registrar of Pesticides, Department of Agriculture, 1056, Getambe, P.O. Box 49, Peradeniya 20400, Sri Lanka

Abstract: Patterns of fish community composition in the Mahaweli ichthyological region of Sri Lanka were examined in agricultural tributaries of the Uma-oya catchment of the upper Mahaweli River in comparison to more pristine streams in a nature reserve in the Amban-ganga catchment. The Uma-oya catchment shows characteristics commonly observed in extensive agricultural exploitation such as impaired water quality and altered riparian vegetation. The most abundant fish species in the two regions were *Garra ceylonensis*, *Devario malabaricus*, and *Rasbora daniconius*, although their relative abundance differed between sites. *G. ceylonensis* and *Neomacheilus notostigma* were the only endemic fish species in common but the latter has been extremely depauperate. Endemism is higher in the reference sites (62.5%) than agricultural sites (ca. 25%); some of the reference streams showed greater diversity with unique fish species and a few species that have not been recorded previously in the catchment. The ichthyofaunal similarity between two catchments was 39% and fish species density and biomass of *G. ceylonensis* and *D. malabaricus* were positively associated with some water quality parameters. The presence of exotic fish species were amongst the primary discriminants between human exploited and least-exploited (reference) streams. The possible negative impact of exotic *Oreochromis niloticus* (Nile tilapia) on indigenous *G. ceylonensis* is highlighted. This paper provides impetus for making several hypotheses for sustainability of stream fish assemblages in highly exploited agricultural catchments in Sri Lanka.

Keywords: Agricultural catchment, *Devario malabaricus*, Exotic fish, *Garra ceylonensis*, Knuckles streams, Mahaweli River basin, Nitrate, Phosphate, *Rasbora daniconius*, Sri Lanka.

INTRODUCTION

Sri Lanka is a small island $(65,662 \text{ km}^2)$ off the southern tip of the Indian peninsula between latitudes 5" 55' and 9" 55' N and longitudes 79" 41' and 80" 53' E. The central cross section of the island is characterized by a three-peneplane altitudinal model [1], which divides prominent slope breaks into coastal lowlands (up to 270 m and 0 - 15 degrees slope), uplands (270 m - 1,060 m altitude and 10 - 35 degrees slope), and highlands with well-defined high plains and plateau (910 m - 2,424 m). This geomorphology gives rise to 103 radially draining perennial river systems, which can be grouped based on fish faunal distribution into six major river basins: Mahaweli, Kelani, Kalu, Gin, Nilwala [2] and Walawe [3].

Sri Lankan streams and rivers house a diverse fish assemblage comprising 34 families from freshwater and saltwater ecosystems. The fish assemblage is not as diverse as other tropical countries [4], but it shares ancestral fish assemblages common to Asia. All of the 19 freshwater fish families recorded [5, 6] also occur in the southern regional part of Western Ghats [7] (i.e., the closest landmass of India). Differences in composition compared with the higher diversity in Western Ghats (25 families) may have appeared during the geological separation in Pleistocene ages [8]. This supports the scenario that these two areas remained in contact before their earlier separation and remained isolated for a long time in support of a distinct fish assemblage (i.e., endemic) in this continental Island.

Pethiyagoda [2] described Sri Lanka's 109 freshwater and brackish species, and found cyprinids the most abundant (41, including 24 introduced fish species; [5]. Of the 85 native freshwater species, 38 are endemic to Sri Lanka [9], and 49% of these are cyprinids, while the rest belong to 25 other families. The taxonomic identification of freshwater fish species is not complete and several indigenous cyprinids known to occur in Western Ghats (India) [7] have been identified as new species in Sri Lanka [10-12]. A most recent update of freshwater and brackish water fish species in Sri Lanka is presented in the Appendix **1**.

There have been few fish surveys along gradients in Sri Lankan streams, and the dominant fish distribution pattern in

^{*}Address correspondence to this author at the Canadian Rivers Institute and Department of Biology, CRI 201, University of New Brunswick, Saint John, New Brunswick, E2L 4L5, Canada; Tel: +1 506 648 5985; Fax: +1 506 648 5811; E-mail: sumith.ja@unb.ca

the highland plateaus is unknown. Studies on freshwater fishes in Sri Lanka have been limited to commercial fisheries, and even these have been largely restricted to some of the man-made reservoirs such as Parakrama Samudra [13], and Tissawewa [14]. In a study of the longitudinal gradient in the upper Walawe River basin from an elevation of 200 m up to 2,000 m above mean sea level (MSL), the diversity and abundance of fishes diminished with ascending altitude, where maximum elevation for occurrence of indigenous fishes was 1,400 m above MSL [3]. A recent comparative study [15] on riverine fish assemblages in dry and wet zones in Sri Lanka revealed varied assemblage composition along the longitudinal gradient, with abundance and assemblage structure varying along the two streams due to habitat characteristics. This implies that there are few potential environmental fish sentinels in streams at higher elevations; more importantly, the endemic species are limited in these areas to less than six [16].

In small islands like Sri Lanka where freshwater fish species are limited, threats can be overwhelmingly detrimental to the overall conservation agenda. Of the 85 freshwater species listed by Pethiyagoda [5], 29 freshwater fish species are listed as threatened and 10 as highly threatened in the context of the national fish conservation agenda. Streams and rivers (i.e. lotic environments) hold two-thirds of the endemic species and they account for more than 90% of threatened or vulnerable fish species [17]. The indigenous fish base is threatened by multiple disturbances including water pollution, sedimentation, deforestation, water diversion and impoundments, exotic fish introductions and over-exploitation [17-19]. Collares-Pereira & Cowx [20] reviewed various threats to freshwater fishes and ranked species introductions as the leading threat. Of the other potential threats, there is an increasing focus on pesticides in Sri Lanka, although the majority of studies have been conducted in the laboratory [21-23] and few are based on real exposure environments [24-26].

Fish population strength and dynamics in streams and rivers are essential components in study designs for fish conservation and management. In this study, we describe the community structure of fish species in streams in two river catchments in Sri Lanka: one with a history of intensive agricultural exploitation, as well as the least exploited catchment in the Mahaweli River basin in a nature reserve. We present results of seasonal sampling using two methods of fishing techniques conducted during February (2009) through January (2010). This preliminary study was designed to ascertain spatial and temporal distribution of abundant fish species in potential river catchments for designing agricultural impact studies on riverine fish species and for collecting baseline reference data.

MATERIALS AND METHODS

Study Area

The Mahaweli River is the longest river (335 km) with the highest discharge in Sri Lanka, and a catchment area of approximately 20% (10,327 km²) of the total area of the country [18, 27]. The upper catchment covers approximately 25% of the central highland in Sri Lanka with more than five distinct basins; the Uma-oya basin is the largest [28]. The mean annual discharge is > 14.5 (\pm 2.8 SD) million m³ (as

measured at the Welimada gauging station during 1993 -2004; Mahaweli Authority, Sri Lanka). The catchment receives annually 1,570 - 2,180 mm of rainfall (as measured in 6 stations within the catchment during 2008 - 2010; Department of Meteorology, Sri Lanka). The temperature maximum 28.7 °C and minimum 16.2 °C were recorded during 2008 - 2009 in the catchment. In addition to agriculture, the catchment is compounded with chanalization for irrigation, and stresses associated with a fishery, tourism, hydro-electricity and water supply for domestic, public and urban necessities. Twelve sites were selected for the collection of baseline information. The sites were represented by 8 locations (i.e., agriculturally impacted sites) of the Uma-oya catchment (stem stream) and its tributary streams, and potential reference locations from the Ambanganga upper catchment. The Amban-ganga headwater streams are located in the Knuckles region draining to the Mahaweli River; Kalu-ganga (river) and Kambarawa-ganga are separate drainage systems in the Mahaweli River basin (Fig. 1, Table 1). The Knuckles is covered with montane forests and an associated buffer zone of approximately 260 km² area which spans from 200 to 1,900 m above MSL [29]. The Knuckles streams represent a part of Amban-ganga catchment which receives annually 1,435 - 2,111 mm of rainfall (as measured in 6 stations within the catchment during 2008 - 2010). The maximum temperature of 31.5 °C and minimum of 20.2 °C was recorded during 2008 - 2009 (Department of Meteorology, Sri Lanka). Intensive human activities in most of the areas have been arrested after the declaration of the area as Conservation Forest in May 2000 by the Government of Sri Lanka. A superficial estimation using a topographical map (1: 63,360; Survey Department, Sri Lanka, 1995) revealed that sampling locations in both catchments were falling into 3^{rd} and 4^{th} river order.

The upper reaches in both catchments are distinctly different from downstream locations, with cascading and down-pouring rapids with steep slopes. The stream sections of other sites in the Uma-oya were gently sloping tributaries with slow to moderate rapids, runs and water stagnant pools. All sampling sections were composed of riffles, runs, cruises and some pools made blocked by boulders. The surrounding topographies of all sections in the Uma-oya were extensively utilized and riparian areas were primarily cleared for vegetable cultivation. When riparian vegetation did exist, it consisted primarily of giant cane (Arundo donax) which grows to 5 - 6 m height, interspersed in rare instances with bushes and taller trees. This plant is often used for fences and trellis and during harvesting the stream is blocked by giant cane clearings and floating remnants can often be seen. The surrounding vegetation in reference streams was a dense rain forest with tall canopy devoid of immediate human impact (Table 1).

Fish Community Assessment

Quantitative sampling was conducted along predetermined sections from the Uma-oya (stream) and Ambanganga catchments in February, July and September (2009) and January (2010). Sampling was always started from the lower (downstream) end of the stream section and proceeded upstream encompassing every geomorphic channel units i.e., pools, runs and riffles. The reach length in any of the location in the Uma-oya and Knuckles streams were not less

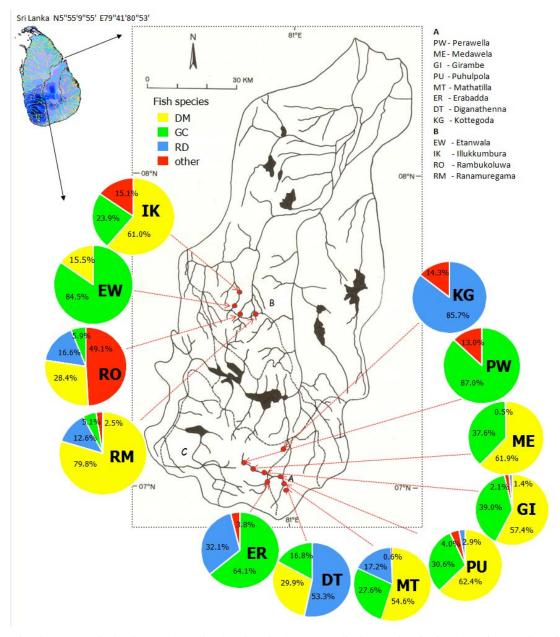


Fig. (1). Map of major stream distribution and sampling locations in the Mahaweli River basin of Sri Lanka: (A) Location of the Uma-oya catchment and sampling sites; and (B) Location of the Amban-ganga catchment and sampling sites (Modified from Silva [18]). Sampling sites are shown by (\bullet). Pie-charts show fish species composition (% by density) of most abundant species of *Garra ceylonensis* (GC), *Devario malabaricus* (DM) and *Rasbora daniconius* (RD) estimated in a single sampling event using composite nets in January, 2010. The composition of other species is as per Table 2.

than 38 m and the stream wetted width: length ratio was at the minimum of 1: 6 and extended up to 1: 400 in fish depauperate situations. In an effort to understand the spatial and temporal scale fish assemblage compositions in study sites, duplicate surveys were conducted representing lowflow months of southwestern and northeastern monsoons.

February and July (2009) samplings were conducted by electrofishing using back-pack EFKO equipment with Honda aggregate; blocking nets were not used. Three fishing runs were conducted at an interval of 35 - 45 min, with a minimum of 30 min of standing time between runs. Bateman *et al.*,[30] proposed single-pass electrofishing as providing accurate estimate of population measures such as length-

frequency distribution of fish. Initial fish surveys were conducted across multiple habitats, using a minimum of two pools and riffle sections to be included in a predetermined stream section (reach) (Table 1). Some of the past studies of Sri Lankan freshwater stream fish community composition and their persistence have been described as pool- and riffledwelling species [16, 31] with different species composition.

September (2009) and January (2010) samplings were conducted by three methods of netting (i.e., one cast nets, two dip nets and one drag net) employing 4 - 5 investigators and collecting all trapped fish. In order to harmonize fishing efforts between sites, three upstream passes were conducted for three types of netting, for example; (1) cast net was

Site [†]	Coordinates	Elev.	Water qu	ality					Habitat property			
		(m) above MSL	Condu. (µS/cm)	DO (mg/L)	NO ³⁻ (mg/L)	PO ₄ ²⁻ (mg/L)	Chlor. a (mg/L)	SO ₄ ²⁻ (mg/L)	Mesohabitat*	Substrate*	Aerial cover (%) [*]	Riparian vegetation*
Uma-oya	ı (stream)											
PW	N06°55'25.9" E080°51'49.4"	1,187	155	7.5 ±0.5	0.079 ±0.015	0.062 ±0.008	1.01 ±0.10	4.4 ±0.7	riffle>>pool>run	Boulders, rubbles, bedrock	50-80	90% giant cane, 10% bushes and tall trees
ME	N06°56'33.9" E080°50'25.3"	1,110	154	6.9 ±0.5	1.222 ±0.160	0.504 ±0.023	5.13 ±0.34	8.8 ±0.8	riffle>>pool>run	Boulders, rubbles, silt	5-10	70% giant cane, 30% bushes
ER	N06°53'00.3" E080°52'38.1"	1,106	173	6.6 ±0.3	0.553 ±0.103	0.259 ±0.029	1.42 ±0.13	5.4 ±0.5	pool>>riffle>run	Rubble, sand, silt	0-20	10% giant cane, 60% bushes and tall trees, 30% open space
DT	N06°51'24.7" E080°57'55.3"	1,058	114	7.2 ±0.5	0.317 ±0.021	0.123 ±0.014	4.29 ±0.30	2.6 ±0.2	pool>run>riffle	Boulders, silt, sand	30-60	100% bushes and tall trees
GI	N06°54'49.5" E080°53'12.5"	1,054	249	8.5 ±1.2	1.103 ±0.044	0.278 ±0.036	7.04 ±0.41	11.7 ±1.4	run>riffle>pool	Rubbles, sand, silt	40-60	100% giant cane
MT	N06°51'58.5" E080°57'11.8"	1,030	91	6.7 ±0.5	0.237 ±0.015	0.108 ±0.014	2.11 ±0.11	1.6 ±0.2	riffle>>pool>run	Boulders, rubbles, silt	5-10	40% giant cane, 10% bushes, 50% open space
PU	N06°54'45.9" E080°55'48.1"	981	236	7.1 ±0.5	0.886 ±0.147	0.094 ±0.019	1.02 ±0.13	9.5 ±1.3	run>pool>riffle	Boulders, sand, silt	10-20	90% giant cane, 10% tall trees
KG	N06°57'41.7" E080°56'09.7"	963	122	7.0 ±0.5	0.400 ±0.01	0.215 ±0.021	4.12 ±0.40	4.7 ±0.1	pool>>riffle>run	Boulders, silt, clay	30-50	40% giant cane, 60% bushes and tall trees
Knuckles	s streams	·										
EW	N07°29'49.8" E080°44'57.8"	807	21	6.6 ±0.4	0.092 ±0.045	0.080 ±0.010	1.92 ±0.31	0.8 ±0.1	pool>>>riffle	Boulders, bedrock, sand, silt	20-40	100% bushes and tall trees (forest cover)
IK	N07°32'08.5" E080°46'19.0"	482	28	6.7 ±0.5	0.165 ±0.12	0.059 ±0.040	1.04 ±0.24	2.2 ±0.1	run>riffle>pool	Boulders, bedrock, rubbles	30-40	100% bushes and tall trees (forest cover)
RM	N07°30'11.8" E080°49'51.3"	339	31	6.8 ±0.5	0.061 ±0.08	0.091 ±0.041	1.17 ±0.22	1.4 ±0.2	pool>riffle>run	Boulders, bedrock, rubbles, silt	80-90	75% bushes and tall tree (forest cover), 25% grass
RO	N07°31'20.2" E080°47'57.0"	217	41	6.7 ±0.4	0.129 ±0.08	0.106 ±0.08	7.16 ±0.56	3.4 ±0.3	run>>riffle>pool	Rubbles, sand, silt	30-50	100% tall trees (forest cover)

 Table 1.
 Water Quality (mean ± SD) and Some Habitat Properties in Sampling Sites in the Uma-Oya and Knuckles Streams

[†]Descriptive site codes see on Fig. (1).

^b Mesohabitat classification was based on Didier & Kestemont [93]; the strength of coverage of each mesohabitat is denoted by (>)
^c Substrate types were approximated to classification by silt (mud or clay, organic muck), sand, gravel (2 - 50 mm), rubble (50 - 200 mm), boulder (> 200 mm), or bedrock.
^c Based on best personal judgment
^c contribution within 5 m from the stream margin

Fish Assemblage Structure of Two Contrasting Stream Catchments

employed in consecutive and non overlapping stream sections, approximately 4 m in length (= diameter of the cast net); (2) 2 dip nets were employed for stream sections in edges in a similar way approximately 50 cm in diameter; and (3) drag net (1 m in width and 6 m in length) was employed for the middle stream sections. The stretched mesh size was 10 mm in all nets. The two sampling methods were standardized as far as possible between sites by means of number of runs, time between consecutive runs, and unit area. During net sampling, all sampling reaches were

isolated at the top and bottom of each reach by stop nets (10 mm stretched mesh size) to prevent fish movement in or out of the area during sampling. In a few occasions, natural boulder barriers provided adequate blockage. All samplings were conducted during the day time between 9:00 to 15:00 hrs.

Penczak & Glowacki [32] studied electrofisher efficiency in stream habitats and have shown a high level of efficiency with less than 5% escapes. It was also reported that there has




Fig. (2). The genus *Devario* in Sri Lankan study streams; (A) *Devario pathirana* (Note characteristic "Y" shape vertical elements on the body); (B), (C) and (D) represent *D. malabaricus* from Kalu-ganga (Rambukoluwa, N06°57'41.7" E80°56'09.7"), Uma-oya (Medawela, N06°56'33.9" E80°50'25.3") and Hatton-oya (Hatton, N06°54'10.8" E80°34'59.8") in the Mahaweli River basin, respectively (Note different vertical element patterns on body across locations. Phenotypically, the presence of "vertical elements" in the pigment pattern in deeperbodied *D. malabaricus* is linked with adulthood [44].

been no significant difference between pooled benthic and non-benthic fish species in the final catch. The cast net was more efficient in catching benthic *G. ceylonensis* in a long reach, which increased sampling efficiency considerably. All fish specimens were identified using morphological and meristic characteristics [2, 12, 33, 34], counted, and measured for total length (L) (\pm 0.1 cm) and weight (W) (\pm 0.01 g) on the site. Fish collected by multiple passes were pooled to represent the total assemblage for the given site and given time.

Taxonomic Discrepancies

D. malabaricus is a widely distributed species in Sri Lanka [2] while its closest relative D. aequipinnatus (McClelland, 1839) has been recorded in the Knuckles drainages [5]. The Danio spp. has been interchangeably identified as D. malabaricus [2, 35-37] and D. aequipinnatus [38-40], as distinct species [41], and declared to be synonymous [42]. Moyle & Senanayake [16] and Wickramanayake & Moyle [32] specified D. malabaricus as deep-bodied species that inhabiting fast-flowing hill streams. Arunachalam [43] reported homologous populations from the Western Ghats (India) streams as D. aequipinnatus. Detailed taxonomic studies on these "two forms" could not be found within the country. However, during the current fish survey some subtle morphological characters such as varied pattern of vertical elements [44] and partly analogous dorsal body curveture to another closest relative D. pathirana were observed in the Knuckles populations over Uma-oya (Fig. (2). For the purpose of this paper, the nomenclature of D. malabaricus (Jerdon, 1849) will be used in order to be consistent with the IUCN [45] and the FishBase database (www.fishbase.org).

Despite broad geographic distribution of *G. ceylonensis* [46], Pethiyagoda [2] reported a sympatric occurrence of *G. phillipsi* (Deraniyagala, 1933; Phillip's Garra) in hilly drainages of the Knuckles region [46]. *G. phillipsi* has shown almost no variation in taxonomical significant characters and was once defined as a sub species of *G. ceylonensis* [2]. We have initiated a genomic assessment of species differences for morphologically cryptic *Garra* specimens from prospective localities for possible sympatric occurrence. For the purpose of this paper, all specimens of the genus *Garra* will be identified as *G. ceylonensis* (Bleeker, 1863).

Sample Analysis

All fish were maintained in well aerated water after capture. After measurements, all immature *G. ceylonensis*, *R. daniconius* and *D. malabaricus* and all other species were released just below the sampling stretch. To calculate fish species per unit area, total numbers were divided by the surface area (m^2) of each study reach, calculated as the length of the reach multiplied by the mean wetted-width based on measurements taken at 5-m intervals. Water samples were taken (January 2010) in pre-cleaned plastic containers and transported on ice and analyzed in the Ecology and Environmental Biology laboratory of the Institute of Fundamental Studies, Kandy, Sri Lanka for major water quality parameters using standard methods [47]. Electrical conductivity, temperature and pH of surface water were measured *in situ*. The hourly temperature profiles in study streams were measured in selected locations by placing HOBO® water temp proV2 data loggers.

Data Assessment and Statistical Analysis

Fish species diversity was measured in terms of evenness and richness using diversity analysis using Shannon-Weaver measure of diversity [48]. Shannon-Weaver index is expressed as:

$$H' = -\sum p_i \ln p_i$$

Where in an assemblage of species, the \sum represents the proportion of _jth individual species (p_j) summed to the total number of species (S).

The evenness is E = H'/lnS where E is the evenness, and S is the number of species. Since, the present study focused two streams in different geographies, the coefficient of biogeographic resemblance (CBR) was calculated; Adite & Thielen [49] used the following formula;

This coefficient was defined as follows:

$$CBR = 2C/(N_1 + N_2)$$

Where C is the number of species common to two streams (localities), N_1 and N_2 the respective number of species in the stream in question. CBR ranges from 0 (no species in common) to 1 (both the same number and kinds of species shared).

Data were presented as either mean \pm standard deviation (SD) or quantitative descriptors (%). Basic descriptive statistics on primary data were obtained using Minitab® version 16. Means of differences were tested using 1-way ANOVA and consistencies in differences were identified by Kruskal-Wallis test. The existence of correlations between fish density and stream gradient was tested by Pearson correlation procedure. Qualitative assessments were made where appropriate. A canonical correspondence analysis (CCA) correlation plot (by XLSTAT® version 2010.3.05 for Widows XP) was performed on water quality variables to facilitate detection of any relationship with fish density and diversity parameters in selected sites. Statistical analyses were performed using Minitab® version 16 for Windows (Minitab, Inc.) and alpha levels were set at 0.05.

RESULTS

Fish Speciation in the Uma-oya

In total, 6,767 of fish specimens were captured and measured. The total catch (%) of D. malabaricus was significantly (p < 0.05) improved by net sampling compared to electrofishing, but both methods achieved similar measures of relative abundance for G. ceylonensis (Fig. (3)); there were insufficient data to compare with other species. Fourteen species were identified from the Uma-oya and tributary streams, and cyprinids represented over 46% of the catch; they had previously been shown to be the most abundant fish species [3, 18, 50]. Initial surveys in the uppermost streams in the higher ranges in the Uma-oya catchment in Nuwara Eliya (1,865 m above MSL) found no fishes and further studies were restricted to downstream locations. The highest elevation site at Perawella (1,187 m above MSL) contained only two fish species: G. ceylonensis (72.4%) and Lepidocephalichthys thermalis (Cobitidae; 27.6%).

Family/Species	English name	Relative abundance (% by number)											
	(Sinhala name)		Knuckles	streams		Uma-oya streams							
		IK	EW	RO	RM	PW	ME	GI	ER	PU	DT	МТ	KG
Cyprinidae	<u>.</u>												<u>.</u>
Garra ceylonensis*	Ceylon stone sucker (Gal pandiya)	23.9	84.5	5.9	9.7	72.4	66.8	37.5	75.6	36.0	50.4	21.7	-
G. phillipsi* ^{††}	Phillip's garra	?	?	?	?	?	?	?	?	?	?	?	-
Rasbora daniconius	Striped rasbora (Dandiya)	-	-	16.6	21.0	-	-	-	11.6	1.7	17.8	4.1	42.8
Devario malabaricus	Giant danio (Rath kailaya)	61.0	15.5	28.4	56.4	-	26.9	43.4	-	54.2	30.6	70.1	-
$D. a equipinnatus^{\dagger\dagger}$	Giant danio	?	?	?	?	-	?	?	-	?	?	?	-
D. pathirana*	Barred danio	-	-	3.6	-	-	-	-	-	-	-	-	-
Tor khudree	Deccan mahseer (Leylla)	0.5	-	10.7	-	-	-	-	-	2.4	-	-	2.3
Puntius bimaculatus	Redside barb (Ipilli kadaya)	1.1	-	17.2	3.9	-	1.6	4.5	3.2	0.8	1.2	1.0	34.5
P. dorsalis	Long snouted barb (Katu kureya)	-	-	0.6	-	-	-	-	-	0.1	-	-	0.1
P. sarana	Olive barb (Mas pethiya)	-	-	-	-	-	-	-	-	-	-	0.1	-
P. martenstyni*	Martenstyn's barb	13.5	-	10.1	-	-	-	-	-	-	-	-	-
P. singhala*	Singhala barb	-	-	3.0	-	-	-	-	-	-	-	-	-
P. kamalika*	Kami's barb	-	-	2.4	-	-	-	-	-	-	-	-	-
P. srilankensis*	Blotched filamented barb (Dankudu pethiya)	0.3	-	1.2	-	-	-	-	-	-	-	-	-
Channidae			1				1				1		
Channa gachua	Snakehead (Paradal kanaya)	-	-	-	-	-	0.1	7.2	1.7	1.1	-	-	-
Channa orientalis	Walking snakehead (Kola kanaya)	-	-	-	2.6	-	-	-	-	-	-	-	-
Clariidae		I	1	1	1		1				1		1
Clarias brachysoma*	Walking catfish (Magura)	-	-	-	0.4	-	-	-	-	-	-	-	-
Cobitiidae			u				u				.		<u>.</u>
Lepidocephalichthys jonklaasi*	Jonklaas's loach (Pulli ehirava)	-	-	-	0.8	-	-	-	-	-	-	-	-
Lepidocephalichthys thermalis	Common spiny loach (Ehirava)	-	-	-	-	27.6	3.7	4.7	0.2	2.6	-	-	-

Table 2. Fish Species Present in Preliminary Sampling Sites in the Knuckles and Uma-Oya Tributaries[†]

32 The Open Conservation Biology Journal, 2011, Volume 5

(Table 2). Contd.....

Family/Species	English name	Relative abundance (% by number)											
	(Sinhala name)	Knuckles streams				Uma-oya streams							
		IK	EW	RO	RM	PW	ME	GI	ER	PU	DT	MT	KG
Balitoridae													
Neomacheilus notostigma*	Banded mountain loach (Puwakbadilla)	-	-	-	5.2	-	-	-	-	-	-	-	0.8
Osphronemidae													
Belontia signata*	Ceylonese combtail (Thalkossa)	-	-	1.2	-	-	-	-	-	-	-	-	-
Cichlidae													
Oreochromis niloticus†	Nile tilapia (Theppeli)	-	-	-	-	-	-	-	-	-	-	-	19.5
Anguillidae													
Anguilla sp.	Eel (Anda)	-	-	-	-	-	-	-	-	-	-	0.3	-
Poeciliidae													
Poecillia reticulata†	Guppy (Saree guppy)	-	-	-	-	-	0.9	1.7	7.7	1.1	-	0.9	-
Xiphophorus hellerii†	Green swordtail	-	-	-	-	-	-	1.0	-	-	-	1.9	-

Descriptive site codes see on Fig. (1).

[‡]Values are pooled average percent abundance of 4 sampling efforts except PU where 3, RM where 2 and IK, EW, RO, PW, DT, MT and KG only one sampling estimates are given. *Endemic fish species.

[†]Exotic fish species. ^{††}Reserved for possible sympatric existence in the Knuckles streams [2].

? = Unknown or data deficient.

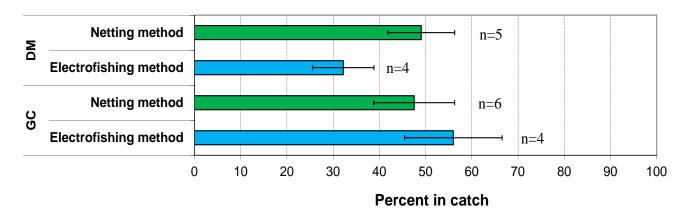


Fig. (3). Population estimates (mean \pm SE) by two sampling techniques, expressed as percentage of total catch (catchability) in stream sections in the Uma-oya. The number (n) of sampling trials in different stream sections are shown on the top of the bar. GC = G. ceylonensis (represents benthic species); DM = D. malabaricus (represents pelagic species).

Between 4 and 7 species were collected at all other sites (Table 2), with the exception of Puhulpola, which contained 9 species. All species represented < 10% of the catch, except for a few dominant species at each site and the dominant species varied between sites. In the middle catchments, regardless of capture method, more than 80% of individuals were either a combination of G. ceylonensis and D. malabaricus or G. ceylonensis and R. daniconius in 9 out of 11 surveys. Irrespective of the stream topography (i.e., riffle, pool, run or mix), season of sampling and fishing method, all of the sites in the Uma-oya were dominated by G. ceylonensis except Girambe (July, January), Puhulpola (September, January), and Mathatilla (January) and G. ceylonensis was completely absent in the Kottegoda site. Alternatively, G. ceylonensis had second dominance to D. malabaricus in five occasions of their co-occurrence. G.

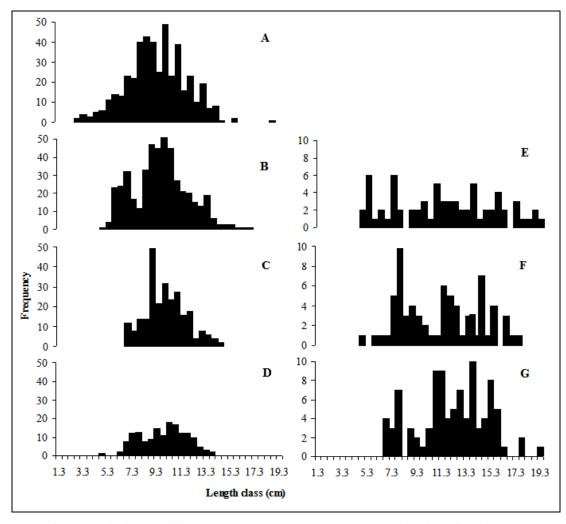


Fig. (4). The length-frequency distributions of Ceylon stone sucker (*G. ceylonensis*) sampled by electrofisher in February 2009 (**A**) and July 2009 (**B**) in Medawela and July 2009 (**E**) in Puhulpola. (**C**) and (**D**) sampled by using 10 mm mesh nets in September 2009 and January 2010 in Medawela, respectively. (**F**) and (**G**) are by 10 mm mesh nets in September 2009 and January 2010 in Puhulpola in the Uma-oya, upper Mahaweli River catchment, Sri Lanka [Population size, Mean \pm SD (**A**) N = 449, 9.5 \pm 2.2; (**B**) N = 470, 9.1 \pm 2.3; (**C**) N = 269, 9.8 \pm 1.6; (**D**) N = 158, 9.8 \pm 1.9; (**E**) N = 70, 11.4 \pm 4.1; (**F**) N = 71, 10.9 \pm 3.1; (**G**) N = 100, 12.2 \pm 2.8. The skewness in probability plots of (**A**), (**B**), (**C**) and (**D**) were unimodal and normally distributed (p < 0.05) while (**E**), (**F**) and (**G**) were bimodal. Means of (**C**) and (**D**) are not significantly different by Kruskal-Wallis test (p > 0.05).

ceylonensis and *D. malabaricus* combination (cooccurrence) accounted over 65.6 through 96.7% of catches in any of the site. Only *G. ceylonensis* in Erabadda had ~76% of abundance that meets the abundance scale (76 - 100%) by a single species as proposed by Jadhav *et al.*,[51].

The upper Mahaweli streams were also dominated by either *R. daniconius* (17.8 and 42.9% of the catch at Erabadda and Kottegoda locations) or *G. ceylonensis* (50.4 and 75.6% of the catch at Diganatenna and Erabadda). The Erabadda site was dominated by *G. ceylonensis* and *R. daniconius* at all times (February, July, September and January), representing between 56 and 100% of the catch. *D. malabaricus* dominated at higher elevation sites at Girambe, Mathatilla and Puhulpola, but sites high in *D. malabaricus* were never high in abundance of *R. daniconius*; at Erabadda and Kottegoda where *R. daniconius* was found, not a single specimen of *D. malabaricus* was found. However, in sites where co-occurrences were observed (Puhulpola, Mathatilla and Diganathenna), *R. daniconius* was always at a lower abundance (Table 2).

Though the *Puntius* genus accounts for more than 20 Sri Lankan cyprinid species [52], there was limited representation in the Uma-oya (Table 2). Out of five *Puntius* spp. reported for most dominance in highland streams [53], *Puntius bimaculatus* was recorded widely in the Uma-oya in excess of 5% and only one specimen each of *P. dorsalis* and *P. sarana* was encountered even though it has been reported as a broadly distributed species across different elevations [50].

Other abundant species (> 5%) included Lepidocephalichthys thermalis, Channa gachua, Poecillia reticulata (Peters, 1859) and Oreochromis niloticus, and a few individuals were collected of Xiphophorus hellerii, Tor khudree and one specimen each of Anguilla sp. and Neomacheilus notostigma. Nile tilapia (O. niloticus) were collected in one of the tributary drainages in Uma-oya (Kottegoda - N06°57′41.7" E80°56′09.7" 963 m above MSL) (5/100 m²), along with *P. bimaculatus* (13 /100 m²) and striped rasbora (*R. daniconius*) (16 /100 m²) in January 2010; this was the only site where *G. ceylonensis* were completely absent. Twenty six individuals of *O. niloticus* in a total length (range) 8.5 - 28.3 cm and weight of 11.25 - 200 g were caught in one collection. This is the first record of the existence of *O. niloticus* in the Uma-oya.

Other than species composition, the population structure of fish exhibited some striking differences among sampling sites. In general, length-frequency data of *G. ceylonensis* in sites where they were present showed clear population structure; left-ward shifting recruitment clusters and right-ward shifting aged-clusters. The skewness in length-frequency probability plots of *G. ceylonensis* in Medawela (Uma-oya) were unimodal and normally distributed (p < 0.05) while in Puhulpola, the population structure was staggering with prominant loss of individuals in some size-classes (Fig. **4**).

Fish Speciation in the Amban-ganga Catchment (Knuckles Streams)

Cyprinid species made up 68.6% (11 of 16) of species found in the Knuckles streams out of 1,063 fish specimens collected (Table 2), with 6 families represented. G. cevlonensis was the dominant species (84.5%) in Etanwala (Theligam-oya upstream). In the rest of the 3 sites, D. malabaricus was dominant and R. daniconius the second most dominant when all 3 species were present. More than 80% of individuals were from three species, with G. ceylonensis, D. malabaricus and R. daniconius representing 880 individuals out of total 1,063 (82.8%); the remaining 12 species were rare. In Rambukoluwa (Kalu-ganga stream), R. daniconius and P. bimaculatus occurred with similar abundance (16.6 and 17.2%, respectively). Cyprinids like P. martenstyni and Tor khudree represented over 10% of individuals in two locations in the Knuckles streams. Similar to the Uma-oya, R. daniconius was completely absent from Etanwala and Illukkumbura sites (Theligam-oya upstream and downstream locations, respectively) while slight to strong inhibition by D. malabaricus was observed in Rambukoluwa (Kalu-ganga) and Ranamure-oya sites (Table **2**).

N. notostigma (Balitoridae) and *Lepidocephalichthys jonklaasi* (Cobitiidae) collectively represented 6% in the Ranamure-oya site. Only 2 specimens of *L. jonklaasi* were collected along the stretch which had the second lowest relative abundance at 0.8%. Several other fish species who had less than 5% abundance were *Puntius singhala*, *P. kamalika*, *P. dorsalis* and *P. srilankensis*, *D. pathirana* (family: Cyprinidae), *Belontia signata* (Osphronemidae), *Channa orientalis* (Channidae) and *Clarias brachysoma* (Clariidae). There were 9 endemic freshwater fish species found in the Knuckles streams out of 12 endemics recorded from the Mahaweli River basin by Silva [18].

Fish Faunal Similarity and Endemism

The highest Shannon-Weaver fish diversity (2.01) was present in Rambukoluwa (Kalu-ganga) and the lowest (0.43) in Etanwala (Theligam-oya upstream) in the Amban-ganga catchment. The ichthyofaunal similarity between two catchments was 39% (Table 3) and fish species diversity was negatively correlated with stream gradients (Pearson correlation (-0.630); $r^2 = 39.6\% p = 0.028$).

All sites in the Knuckles streams were allied with diversity rather than density indices (Fig. 4). Fish density estimates did not show linear relationships with environmental variables (e.g., nitrate, phosphate, sulphate, chlorophyll-*a* content) (p = 0.189) (Fig. 4). However, there were significant associations of phosphate (Pearson's correlation 0.851, p < 0.001) and nitrate (Pearson's correlation 0.662, p = 0.019) with *G. ceylonensis* density and overall density with phosphates (Pearson's correlation 0.883, p = < 0.001) and nitrates (Pearson's correlation 0.783, p = 0.003). Also, there was a positive association of nitrate content and *D. malabaricus* density (Pearson's correlation 0.617, p = 0.033).

Endemism is highest in the Amban-ganga (reference) catchment in the Knuckles area compared to the agricultural (Uma-oya) catchment (Table 3). Kalu-ganga in the Knuckles showed highest endemism (61.5%) where, 7 out of 11 species were endemic to the country. In the Uma-oya, only

Table 3. Fish Diversity Indices in Sampling Sites (Descriptive Site Codes See on Fig. (1).

Index		Uma-oya stream								Knuckles streams				
	PW	ME	ER	DT	GI	МТ	PU	KG	EW	IK	RM	RO		
No. of species (S)	2	6	6	4	7	8	9	6	2	6	8	11		
No. of individuals/100 m ² (mean) [†]	1.6	232.3	138.7	58.8	76.3	66.5	85.4	37.2	28.7	16.8	46.0	15.4		
Shannon-Weaver diversity (H')	0.59	0.93	0.73	1.07	1.17	0.90	1.07	1.13	0.43	1.01	1.20	2.01		
Evenness (H'/lnS)	0.85	0.52	0.41	0.77	0.60	0.46	0.49	0.70	0.62	0.56	0.58	0.84		
Dominance [*]	-	0.93	-	0.81	0.81	0.93	0.91	-	1.0	0.85	0.70	0.34		
Coefficient of Geographic Resemblance (CBR)		<u>.</u>	<u>.</u>			<u>.</u>		0.	39					
Endemism (%)	50	16.6	16.6	25	14.3	14.3	11.1	20	50	25	50	61.5		

[†]Data averaged to a single fishing effort where multiple sampling events performed.

• Calculated for the most abundant pair of G. ceylonensis and D. malabaricus.

Fish Assemblage Structure of Two Contrasting Stream Catchments

G. ceylonensis and *N. notostigma* were found to be endemic; the latter was a single specimen (Kottegoda site). *P. bimaculatus* (Bleeker, 1863) was one of the common species found in both geographies; relative abundance varied from 0.8 - 34.6% in the Uma-oya stream and 1.1 - 17.2% in the Knuckles streams (Table **2**).

One of the most intriguing observations of this study was that there seemed to be small-scale inhibition between the two fish species, striped rasbora (*R. daniconius*) and giant danio (*D. malabaricus*). Of the 8 sites in the Uma-oya stream, *R. daniconius* was found only in 5 sites and except Puhulpola, other 4 locations can be categorically identified as tributary streams from various altitudes (Fig. 1); attempts to find *R. daniconius* in extended stream sections outside the pre-determined sampling stretches were unsuccessful. There were comparable abundance of *R. daniconius* in Erabadda site (1,106 m above MSL) in February (2009), July (2009), September (2009) through January (2010) ranging from 7 - 24 individuals /100 m².

In the Uma-oya catchment, it is increasingly common to observe thick stands of giant cane (Arundo donax) either planted or invaded in stream banks. The relative contribution of this vegetation type in stream banks of 8 study sites was in a range from none (i.e., zero percent, where dominant vegetation type other than A. donax) to 100% of A. donax (Table 1). There was a negative relationship [54] between percent A. donax stand in the riparian area and the abundance of *R. daniconius* (Table 2) although the correlation (-0.541) was statistically non significant (p = 0.165). However, quantitative observations showed that at sites (n = 4) where A. donax stand was 70 - 100% had a lesser abundance (0 -1.7%) of *R. daniconius*. Alternatively, in sites (n = 3) where A. donax stand was 0 - 40% had a higher relative abundance of R. daniconius in a range from 11.6 - 42.7%; the only exception was at Mathatilla where lesser abundance of R. daniconius (4.1%) was observed under lesser riparian stand of A. donax (40%).

DISCUSSION

In total, 23 fish species were categorically identified in the Uma-oya and Knuckles streams. Sampling may have underestimated carnivorous predatory species that are more active at night [55, 56]. Although *Clarias teysmanni*, *Ompok bimaculatus, Channa striata, C. punctata, C. marulius,* and *Anabas testudineus* have been reported to be present in the Mahaweli River basin, only *Clarias brachysoma, Channa gachua* and *C. orientalis* were encountered (Appendix 1). *C. gachua* is one of the secondary consumers in Sri Lankan freshwater fishes [57], and they may have contributed to the fish structure in some of the locations in the Uma-oya. Mirandu *et al.*,[58] reported the presence of *C. orientalis* in the Knuckles streams which has been restricted to the southwestern ichthyological province.

No native species were found at the highest elevation, which agrees with with Costa [59] that highland plateau streams at an elevation of approximately 2,200 m are sparsely colonized by rainbow trout (*Oncorhynchus mykiss*) that were introduced to Sri Lanka in 1889. The highest site with fish (1,187 m) contained only *G. ceylonensis* and *Lepidocephalichthys thermalis* which are both benthic dwellers adapted for periodic torrential conditions [60] with

dorsoventrally compressed bodies with flattened heads, broad pectoral fins, and reduced or absent gas bladders [8]. Previous studies have concluded that the highland plateau in Sri Lanka is dominated by either *G. ceylonensis* and *L. thermalis* [3] or *R. daniconius* and *N. notostigma* [16]. Silva [18] reported the occurrence of *Lepidocephalichthys jonklaasi* on the southern slopes of the Knuckles range although Pethiyagoda [2] and Ott & Ende [61] have reported its type locality in southwestern parts of Sri Lanka.

According to the ichthyofaunal compilation by Silva [18], 44 species have been recorded in the Mahaweli River basin out of 58 indigenous and endemic fish species in Sri Lanka, with G. ceylonensis, R. daniconius and D. aequipinnatus most common. Both stream catchments showed these species to be dominant, consistent with Starmühlner [62], who reported that upper-course fish community between 500 - 1,500 m were dominated by populations of D. malabaricus, R. daniconius, P. bimaculatus, L. thermalis and N. notostigma under low flow velocity regimes of 0 - 75 cm sec⁻¹. Starmühlner [62] also found that G. ceylonensis dominated at current velocities from 30 and above 100 cm sec⁻¹, implying that G. ceylonensis prefers high flow area. G. ceylonensis is widely distributed in Sri Lanka across streams below 100 to 1,500 m above MSL elevations [3, 15, 62], and N. notostigma is a common dispersant in mid to high elevations (500 - 1,500 m above MSL) under low flow velocity regime of 0 - 75 cm sec⁻¹ [62]. Although several authors [3, 18] identified P. bimaculatus as endemic to Sri Lanka, recent records [52] suggest this may be a common dispersant from the Indian mainland.

The abundance of D. malabaricus in either the first or second rank in highland streams has not been reported in other catchments [3]. Similarly, Arunachalam [43] recorded D. aequipinnatus (= D. malabaricus; [2]), R. daniconius and G. mullya were most abundant in all streams within 600 -800 m elevations in the Western Ghats in India. The similarities of fish communities in Sri Lanka and Western Ghats has also been reported by Kortmulder et al., [63]. If there really is spatial competition between these species, as previously suggested by Moyle & Senanayake [16], this could partly explain the absence or near-absence of R. daniconius from some of the locations in the Uma-oya and the Knuckles streams with high densities of D. malabaricus. It has been suggested that R. daniconius and D. malabaricus are mutually incompatible for niche utilization for food resources [16, 39], although there were several sites in this study where they were mutually abundant: Rambukoluwa (217 m above MSL); February, 2009 in Ranamure-oya (339 m above MSL) and Diganatenna in the Uma-oya (1,058 m above MSL).

The limited fish faunal assemblages in the Uma-oya are ecologically significant as only single species of *Garra*, *Devario* and *Rasbora* are represented, and 14, 6 and 14 species are reported in these genera in India, respectively [8]. Of 17 member species of the genus *Garra* reported on the African continent, 11 species have been reported in Ethiopia alone [64]. The significant abundance of *D. malabaricus* in the Mahaweli River basin (15.5 - 61% in the Knuckles streams and 26.9 - 70.1% in the Uma-oya stream) in contrast to 0.06% in the Walawa River basin [3] suggests that they

may also be useful as an environmental sentinel. According to De Silva *et al.*,[65], *R. daniconius* and *Devario* spp. (i.e. *D. aequipinnatus*) were recorded to be amongst the cohabiting species in Sri Lankan streams. However, Moyle & Senanayake [16] speculated limited co-occurrence of *R. daniconius* with *D. malabaricus* due to competition for niche dimensions. The lesser abundance of *G. ceylonensis* in the Knuckles streams may be site-specific where abundance of food resources such as algal biomass is limited due to aerial forest cover [66].

One of the interesting observations of this survey was the occurrence of *Devario pathirana* and *P. kamalika* in the Kalu-ganga (Rambukoluwa), which has reported to be found from the southwestern ichthyological province before [2]. These species has not been recorded in the ichthyofaunal compilation of the Mahaweli River basin by Silva [18]. In fact, Silva's [18] freshwater fish compilation in the Mahaweli ichthyological province did not record the presence of *Puntius* (= *Barbus*) *amphibius*, which was subsequently named as *P. kamalika* [12] (Appendix 1).

Stream types in Sri Lanka can be differentiated into rocky hill (Perawella - Uma-oya stream; Etanwala and Ranamuregama - Knuckles streams) versus winding hill (all others), into wet zone and dry zone streams, and into high elevation and low elevation. Schut et al., [39] found that R. daniconius distribution was restricted to winding hill streams while *D. malabaricus* to rocky hill streams. Weliange [15] reported that R. daniconius is one of the species commonly found in the wet zone and the dry zone in Sri Lanka (below 200 m above MSL). Along a longitudinal gradient in the upper Walawe River basin from an elevation of 200 m up to 2,000 m above MSL, Jinadasa et al., [3] recorded that the rank abundance at lower elevations was in the order of R. daniconius>P. bimaculatus>G. ceylonensis whereas the abundance was in the order of G. ceylonensis>Schistura notostigma>Lepidocephalichthys thermalis above 600 m MSL. Therefore, R. daniconius in principle may be a low elevation species, but Jinadasa et al.,[3] did not observe a dominant distribution of D. malabaricus in higher elevations in Sri Lanka, as observed in our study. The co-occurrence and positive association of fish species in assemblages is a subject of extensive debate in tropical streams [67].

Distributions are commonly referred to ichthyofaunal provinces which include endemic species which are "native to and restricted to that system" [68, 69] and Sri Lanka has 14.2% proportion of endemic freshwater finfish species [70]. The Knuckles streams were host for several of the highly endangered or vulnerable fish species such as *D. pathirana*, *L. jonklaasi*, *P. srilankensis* and *P. martenstyni*. Pethiyagoda [5] listed 29 endemic freshwater fish species as threatened and 10 as highly threatened in the context of national fish conservation agenda. Several of these species are confined to the Knuckles streams, including *P. srilankensis* [34] and *G. phillipsi* and *D. aequipinnatus* [2] which are listed as data deficient (DD) in the IUCN Red List [45] due to incomplete life history status.

Data on biodiversity in Sri Lanka is not complete; several cyprinids have recently been added to freshwater fishes [10, 11], and one species has been rapidly declining (*Macrognathus pentophthalmos* (Teleostei: Mastacembelidae) [71]. *P. singhala* (Duncker, 1912) and *P.*

kamalika are endemic and have been recently identified elsewhere in Sri Lanka [12] and were probably previously misidentified as *P. filamentosus* and *P. amphibius*, respectively [34, 72]. Some of the species known to occur in the southwestern ichthyological province (type locality) were identified in the Mahaweli ichthyological province, which include *C. brachysoma*, *D. pathirana* and *P. kamalika* [2, 12]. This implies that conservation strategies should expand to a wider geographical range than earlier assumed.

The diversity and composition of fish assemblages along the gradient of a river/stream is in agreement with the "river continuum concept" [73]. Generally, there is a progressive increase in ichthyomass downstream, thus relatively a small ichthyomass could be expected in small streams [74]. The present study revealed that phosphate and nitrate levels were positively associated with the density of G. ceylonensis and more interestingly D. malabaricus with nitrate levels at the catchment level. Dejenie et al., [75] similarly found that Garra biomass was positively related to nutrients in reservoirs. Garra was positively associated with Devario in the Uma-oya stream, suggesting that maximum resource utilization may be at the expense of other species. P. dorsalis was depauperate in the middle catchment (900 - 1,200 m above MSL) of the Uma-oya. De Silva et al., [50] observed that P. bimaculatus was positively correlated and P. dorsalis was negatively correlated with conductivity and phosphate. The intensive year-round agricultural practices over the past several decades may have placed stress on P. dorsalis populations in the Uma-oya. Eutrophication presumably increases the algae and diatoms [50] that P. bimaculatus feeds on [2].

Martin-Smith & Laird's [76] alternate mechanism of water physico-chemical alteration to species diversity require considerable data basis for acceptable correlations. Obviously, low oxygen may have least impact on R. daniconius because this species can explore water-air interphase and gulp air while feeding [76]. Bhat & Maguran [67] stated that habitats that are altered or disturbed by human activities can result in deviations from the co-occurrence patterns found in undisturbed localities. Since, all sampling sites with none or limited R. daniconius are located in the stem stream of the Uma-oya, extensive pollutant impacts could be anticipated. Habitat changes may also be playing a role - giant cane (Arundo donax) originated in the Asia and Mediterranean countries and has become widely established in the Uma-oya catchment [77]; Arundo stands may impact on R. daniconius existence whose diets are largely composed of allochthonous insects sourced from riparian vegetation [62]. Prem Kumar & John [78] have shown that R. daniconius prefers terrestrial drift food, mainly feeding on hymenopterans and coleopterans.

There was a consistently higher number of *Puntius* species in a single location in Kalu-ganga stream (Knuckles) with a total species composition of 6 as compared to 3 (besides *P. bimaculatus*, only a single specimen each of *P. dorsalis* and *P. sarana* were found) across 8 locations in the middle catchment (altitude 900 - 1,200 m above MSL) of the Uma-oya. Jinadasa *et al.*,[3] recorded 8 *Puntius* species across the Walawa River basin while Fernando *et al.*,[79] recorded 11 species across four major river basins in Sri Lanka with co-associations on various aspects [39].

The Open Conservation Biology Journal, 2011, Volume 5 37

Potential Impact by Exotic Fish Species

It is well known that anthropogenic impact favors exotic invasions [80, 81]. No exotic species were found in the Knuckles reference area but *O. niloticus* (Linnaeus, 1758) (family Cichlidae), *P. reticulata* (Peters, 1859) and *X. helleri* were found in the agricultural areas (Uma-oya). Collares-Pereira & Cowx [20] reported species introductions as the leading threat to freshwater fishes in the world, and their presence is regarded as a serious biotic pollutant [82]. In Sri Lanka, the out-competing of indigenous stream fishes by exotics (i.e. especially tilapians fishes) has not been reported in the literature [79, 83-85], but negative concerns have mounted on exotics with limited evidence [5, 19, 86].

The introduction of O. niloticus was intensified in mid 80's due to its fast growth and lower trophic position [87], and its use by fisheries biologists and managers for aquaculture and fisheries development. Reservoir fishing of exotic species is one of the important food fish exploitation ventures in Sri Lanka [4], and these species disperse because of unintentional releases from aquaculture and flooding [88]. Most of the endangered and vulnerable freshwater fish species (73%) in Sri Lanka occur only in lotic habitats associated with forested streams in higher altitudes, and the lower thermal tolerance of O. niloticus compared to O. mossambicus [89] suggests it is a threat to hillside stream fish communities. Fernando et al., [79] caught sixty six (66) individuals of O. mossambicus during 278 fish collections in the Kelani River basin: O. niloticus is a food fish species introduced into inland reservoirs and can be invaded or intentionally or unintentionally introduced into tributary rivers and streams subsequently [79].

P. reticulata (Peters, 1859) and X. hellerii are exotic fish introductions from the aquarium industry [90]. X. hellerii was found in two locations, whereas P. reticulata was found in five locations and exceeded 5% in Girambe in the Umaoya. The presence of these exotics should be viewed with caution since Goren & Galil [91] reported examples of nonnative poeciliids out-competing native species and causing the extirpation of G. rufa from the Qishon River basin and G. ghoerensis from the southern Dead Sea in Israel. Members of Poeciliidae prey upon indigenous and endemic fish larvae and post-larvae, which have been deprived of sheltering structures. Casatti et al., [81] observed P. reticulata abundance over 50% in degraded habitats in Brazilian streams. Orrego et al., [92] reported the occurrence of Gambusia affinis (Family: Poeciliidae) in association with pollution in Chilean rivers.

Impact of Exploitation

Local people exploit some populations as a protein source in the Uma-oya and the Knuckles tributaries for large "food-size" individuals such as *G. ceylonensis*, *Tor khudree* and *C. gachua* (Jayakody A. Sumith, pers. observ.). The Puhulpola site seems to be a fishery hotspot for local subsistence fishermen using gill nets and cast nets. Data presented in this paper (see Fig. 4) has direct implications on the above contention. Highly crafted fish traps made of twigs called "*kemana*" are used as fixed contrivances in the form of funnel shapes at the upstream drainages to catch ascending fish during spawning times (Fig. 6). This type of fishing method has been possible due to reported upstream migration of *Garra* spp. in small rocky hill streams for spawning with the onset of heavy rains [2, 18].

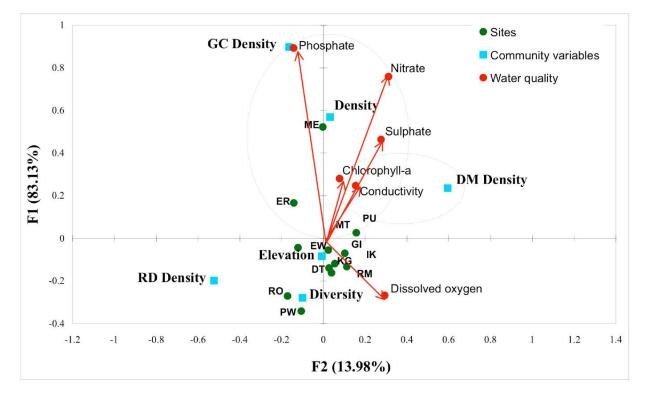


Fig. (5). Plot of Canonical Correspondence Analysis (CCA) on stream water quality variables and fish density and diversity parameters in selected sites in the Uma-oya and Knuckles streams. GC = G. *ceylonensis* (represents benthic species); DM = D. *malabaricus* (represents pelagic species); Descriptive site codes see on Fig. (1).



Fig. (6). Highly crafted fish trap "kemana" (above) and trap mouth (below) which is used to catch stream ascending Garra species (Photos by Jayakody A. Sumith).

In conclusion, we selected an agriculturally exploited catchment in the Uma-oya and a least-exploited catchment in the Knuckles forested area for baseline data. The Uma-oya catchment shows characteristics commonly observed in extensive agricultural exploitation such as impaired water quality and altered riparian vegetation. The most abundant fish species in the two regions were *G. ceylonensis*, *D. malabaricus*, and *R. daniconius*, although their relative abundance differed between sites. The Knuckles streams showed no exotic species and a higher level of endemism. It appears that extensive agriculture activities may induce fish species "homogenization" (favoring more abundance of certain groups of indigenous species over others) but inadequate data on "historical" status in specific ecosystems prevent making strong conclusions.

ACKNOWLEDGEMENTS

This preliminary survey was carried out with the financial support from the Canada Research Chair program for Eco-system Health Assessment to Kelly R. Munkittrick. Additional funding support through IAEA Research Contract No. 2008R150790 to the first author is gratefully acknowledged. Authors are grateful to K. B. Ranawana, Department of Zoology, University of Peradeniya for additional support in fish identification and Lakmal Ranaweera, N. K. Dasanayake, and D. M. Ranaweera for helping with field sampling. We thank two anonimous reviewers for their constructive comments in the earlier version of this manuscript.

APPENDIX 1.

List of native freshwater and brackish water fish species in Sri Lanka and the status of geographic similarity with the Western Ghats (India)

Order	Family	Species ^[2, 18, 52, 94]	Existence in the Mahaweli River basin (Sri Lanka) ^[18]	Existence in the Western Ghats (India) ^[7, 95-97]
Elopiformes	Megalopidae	Megalops cyprinoids (Broussonet)	×	\checkmark
Anguilliformes	Anguillidae	Anguilla nebulosa (McClelland)	\checkmark	×
		A. bicolour (McClelland)	\checkmark	\checkmark
		A. bengalensis (Gray)	×	\checkmark
Clupeiformes	Clupeidae	Ehirava fluviatilis (Deraniyagala)	\checkmark	×
Cypriniformes	Cyprinidae	Amblypharyngodon melettinus (Valenciennes)	\checkmark	×
		A. grandisquammis (Jordan & Starks 1917)	×E	×
		Chela laubuca (Hamilton-Buchanan)	\checkmark	\checkmark
		C. ceylonensis (Hamilton-Buchanan 1821)	×E	×
		Devario malabaricus (Jerdon)	\checkmark	\checkmark
		D. pathirana (Kottelat & Pethiyagoda 1990)	\sqrt{E} (this study)	×
		D. aequipinnatus (McClelland 1839)	\checkmark	\checkmark
		Esomus thermoicos (Valenciennes)	×E	×
		<i>E. danricus</i> (Hamilton-Buchanan)	\checkmark	\checkmark
		E. lineatus (Ahl)	×	×
		Garra ceylonensis (Bleeker)	√E	×
		G. phillipsi (Deraniyagala 1933)	√E	×
		Labeo dussumieri (Valenciennes)	\checkmark	\checkmark
		L. fisheri (Jordan & Starks 1917)	√E	×
		L. Lankae (Deraniyagala)	×E	×
		L. porcellus (Heckel 1838)	×	\checkmark
		L. rohita (Hamilton-Buchanan)	×	\checkmark
		Laubuca insularis (Pethiyagoda, Kottalat, Silva, Maduwage & Meegaskumbura 2008)	×E	×
		L. lankensis (Pethiyagoda, Kottalat, Silva, Maduwage & Meegaskumbura 2008)	×E	×
		<i>L. ruhuna</i> (Pethiyagoda, Kottalat, Silva, Maduwage & Meegaskumbura 2008)	×E	×
		<i>L. varuna</i> (Pethiyagoda, Kottalat, Silva, Maduwage & Meegaskumbura 2008)	×E	×
		Puntius asoka (Kottelat & Pethiyagoda 1989)	×E	×
		P. bandula (Kottelat & Pethiyagoda 1991)	×E	×
		P. amphibius (Valenciennes)	×	\checkmark
		P. bimaculatus (Bleeker)	\checkmark	\checkmark
		P. chola (Hamilton-Buchanan)	\checkmark	\checkmark
		P. cumingii (Günther)	√E	×

		P. dorsalis (Jerdon)	\checkmark	\checkmark
		P. martenstyni (Kottelat & Pethiyagoda 1991)	×E	×
		P. nigrofasciatus (Günther)	$\sqrt{\mathbf{E}}$	×
		P. pleurotaenia (Bleeker)	×	\checkmark
		P. sarana (Hamilton-Buchanan)	\checkmark	\checkmark
		P. singhala (Duncker)	\sqrt{E}	×
		P. srilankensis (Senanayake 1985)	\sqrt{E}	×
		P. titteya (Deraniyagala)	\sqrt{E}	×
		P. vittatus (Day)	×	\checkmark
		P. ticto (Hamilton-Buchanan)	\checkmark	\checkmark
		P. kamalika (Silva, Maduwage & Pethiyagoda)	\sqrt{E} (this study)	×
		P. reval (Meegaskumbura, Silva, Maduwage & Pethiyagoda)	×E	×
		P. punctatus (Day)	×	×
		P. kelumi (Pethiyagoda, Silva, Maduwage & Meegaskumbura)	×E	×
		Rasbora caverii (Jerdon)	×	\checkmark
		R. daniconius (Hamilton-Buchanan)	\checkmark	\checkmark
		R. wilpita (Kottelat & Pethiyagoda 1991)	×E	×
		R. vaterifloris (Deraniyagala)	\sqrt{E}	×
		R. armitagei (Gabadage & Karunaratna 1994)	×E	×
		R. naggsi (Manamendra-Arachchi & Perera 1993)	×E	×
		Tor khudree (Sykes)	\checkmark	\checkmark
		Horadandia atukorali (Deraniyagala)	×	×
F	Balitoridae	Acanthocobitis urophthalmus (Günther)	×E	×
		Nemacheilus notostigma (Bleeker)	\sqrt{E}	×
(Cobitidae	Lepidocephalichthys jonklaasi (Deraniyagala 1956)	\sqrt{E}	×
		L. thermalis (Valenciennes)	\checkmark	\checkmark
Siluriformes E	Bagridae	Mystus gulio (Hamilton-Buchanan)	×	\checkmark
		M. cavasius (Hamilton-Buchanan)	×	\checkmark
		M. vittatus (Bloch)	\checkmark	\checkmark
		M. keletius (Valenciennes)	\checkmark	\checkmark
		M. ankutta (Pethiyagoda, Silva & Maduwage 2008)	×E	×
(Clariidae	Clarias brachysoma (Günther)	\sqrt{E} (this study)	×
		C. nebulosus (Deraniyagala)	×E	×
		C. teysmanni (Bleeker)	\checkmark	×
ŀ	Heteropneustidae	Heteropneustes fossilis (Bloch)		\checkmark
		H. microps (Günther 1864)	×	×
		a 111 1	1	
s	Siluridae	Ompok bimaculatus (Bloch)	\checkmark	\checkmark

Cyprinodontiformes	Aplocheilidae	Aplocheilus dayi (Steindachner)	×	×
		A. parvus (Raj)	×	×
		A. werneri (Meinken)	×	×
		A. blockii (Arnold)	×	\checkmark
		A. Panchax (Hamilton-Buchanan)	×	\checkmark
		A. lineatus (Valenciennes)	×	\checkmark
Beloniformes	Adrianichthyidae	Oryzias melastigma (McClelland)	×	\checkmark
	Belonidae	Xenentodon cancila (Hamilton-Buchanan)	×	\checkmark
	Hemirhamphidae	Hyporhamphus limbatus (Valenciennes)	\checkmark	\checkmark
		Zenarchopterus dispar (Valenciennes)	×	×
	Mastacembelidae	Macrognathus aral (Bloch & Schneider 1801)	×	×
		M. pentophthalmos (Gronow, in Gray 1854)	×	\checkmark
		Mastacembelus armatus (La Cepūde 1803)	\checkmark	×
Sygnathiformes	Syngnathidae	Microphis brachyurus (Bleeker)	×	×
		M. ocellatus (Duncker)	×	×
Synbranchiformes	Synbranchidae	Ophisternon bengalense (McClelland)	×	×
		Monopterus desilvai (McClelland)	×E	×
Perciformes	Anabantidae	Anabas testudineus (Bloch)	\checkmark	\checkmark
	Cichlidae	Etroplus maculatus (Bloch)	\checkmark	\checkmark
		E. suratensis (Bloch)	\checkmark	\checkmark
	Channidae	Channa ara (Deraniyagala)	×E	×
		C. gachua (Hamilton-Buchanan)	\checkmark	×
		C. orientalis (Bloch & Schneider)	\checkmark	\checkmark
		C. punctata (Bloch)	\checkmark	\checkmark
		C. striata (Bloch)	\checkmark	\checkmark
		C. marulius (Hamilton-Buchanan)	\checkmark	\checkmark
		C. asiatica (Linnaeus)	×	×
	Monodactylidae	Monodactylus kottelati (Pethiyagoda 1991)	×	×
	Kuhliidae	Kuhlia marginata (Cuvier)	×	×
	Eleotridae	Eleotris fusca (Forster)	×	×
		Butis butis (Hamilton-Buchanan)	×	×
	Gobiidae	Awaous melanocephalus (Bleeker)	×	×
		Sicyopterus griseus (Day)	×	\checkmark
		<i>S. halei</i> (Day 1888)	×E	×
		Sicyopus jonklaasi (Klausewitz & Henrich 1986)	×E	×
		Stenogobius macropterus (Duncker)	×E	×
		Stiphodon martenstyni (Watson)	×E	×
		Schismatogobius deraniyagalai (Kottelat & Pethiyagoda 1989)	×E	×
		Glossogobius giuris (Hamilton-Buchanan)	\checkmark	\checkmark

	Osphronemidae	Belontia signata (Günther)	$\sqrt{\mathbf{E}}$	×
		Malpulutta kretseri (Deraniyagala)	×E	×
		Pseudosphromenus cupanus (Cuvier)	×	×
		Trichogaster pectoralis (Regan)	×	×
		Osphronemus goramy (Lacepede)	×	\checkmark
	Toxotidae	Toxotes chatareus (Hamilton-Buchanan)	×	×
Tetraodontiformes	Tetraodontidae	Tetraodon fluviatilis (Hamilton-Buchanan)	×	×
		T. nigroviridis (Marion de Procé)	×	×

(1) present; (X) absent; (E) endemic to Sri Lanka

REFERENCES

- Vitanage PW. A study of geomorphology and morphotectonics in Ceylon; 1970: Proceedings of the seminar on geochemical prospecting methods and techniques, University of Ceylon, Peradeniya, Sri Lanka. 1970; pp. 391-406.
- [2] Pethiyagoda R. Freshwater fishes of Sri Lanka. The Wildlife Heritage Trust of Sri Lanka, Sri Lanka. 1991; 362 p.
- [3] Jinadasa J, Herath HMBK, Samarasinghe JMHSK. Species composition and altitudinal distribution of fish in upper Walawe River basin in Sri Lanka. Sri Lanka J Aquat Sci 2003; 8: 67-83.
- [4] Fernando CH. Reservoirs and lakes of Southeast Asia (Oriental region); In: Taub FB, Ed. Lakes and Reservoirs, Elsevier Science Publishers B.V., Amsterdam, The Netherlands. 1984; pp. 411-46.
- [5] Pethiyagoda R. Conservation of Sri Lankan freshwater fishes. In: Bambaradeniya CNB, Ed. The Fauna of Sri Lanka: Status of Taxonomy, Research and Conservation. World Conservation Union, Colombo. 2006; pp. 103-12.
- [6] Amarasinghe US, Weerakoon DEM. Present status and future strategies for the management of reservoir fisheries in Sri Lanka, In: De Silva SS, Amarasinghe US, Eds. Status of Reservoir Fisheries in Five Asian CountriesNACA Monograph No. 2. Network of Aquaculture Centers in Asia-Pacific, Bangkok, Thailand. 2009; pp. 69-98.
- [7] Dahanukar N, Raut R, Bhat A. Distribution, endemism and threat status of freshwater fishes in the Western Ghats of India. J Biogeogr 2004; 31: 123-36.
- [8] Wikramanayake ED. Ecomorphology and biogeography of a tropical stream fish assemblage: evolution of assemblage structure. Ecology 1990; 71(5): 1756-64.
- [9] Bahir MM, Gabadage DE. Taxonomic errors and inaccuracies in Sri Lanka's Red List, 2007: a cautionary note. J Threatened Taxa 2009; 1(10): 525-29.
- [10] Meegaskumbura M, Silva A, Maduwage K, Pethiyagoda R. Puntius reval, a new barb from Sri Lanka (Teleostei: Cyprinidae). Ichthyological Exploration of Freshwaters 2008; 19(2): 141-52.
- [11] Pethiyagoda R, Kottelat M, Silva A, Maduwage K, Meegaskumbura M. A review of the genus *Laubuca* in Sri Lanka, with description of three new species (Teleostei: Cyprinidae). Ichthyol Explor Freshw 2008; 19(2): 7-26.
- [12] Silva A, Maduwage K, Pethiyagoda R. Puntius kamalika, a new species of barb from Sri Lanka (Teleostei: Cyprinidae). Zootaxa 2008; 1824: 55-64.
- [13] Duncan A. Assessment of factors influencing the composition, body size and turnover rate of the zooplankton in Parakrama Samudra, an irrigation reservoir in Sri Lanka. Hydrobiologia 1984; 113: 201-15.
- [14] Piet GJ, Guruge HP. Diel variation in feeding and vertical distribution of ten co-occurring fish species: consequences for resource partitioning. Environ Biol Fishes 1997; 50: 293-307.
- [15] Weliange WS. Spatio-temporal distribution of macroinvertebrates and fish and their trophic relationships in two contrasting tropical rivers in Sri Lanka. PhD Thesis, Institute of Ecology, University of Innsbruck, Austria, 2007; 150 p.
- [16] Moyle PB, Senanayake FR. Resources partitioning among the fishes of rainforest streams in Sri Lanka. J Zool Lond 1984; 202: 195-223.

- [17] Wijeyaratne MJS. Conservation of freshwater fish biodiversity in Sri Lanka. Sustain Dev 1993; 1: 61-73.
- [18] Silva EIL. Discontinuum of the Mahaweli River and its impact on the distribution and diversity of indigenous riverine fish fauna In: Erdelen W, Preu C, Ishwaren N, Madduma Bandara CM. Eds. Proceedings of the International and Interdisciplinary Symposium: Ecology and Landscape Management in Sri Lanka. 1993; pp. 397-414.
- [19] Pethiyagoda R. Threats to the indigenous freshwater fishes of Sri Lanka and remarks on their conservation. Hydrobiologia 1994; 285: 189-201.
- [20] Collares-Pereira MJ, Cowx IG. The role of catchment scale environmental management in freshwater fish conservation. Fisheries Manage Ecol 2004; 11: 303-12.
- [21] Pathiratne A, Ranasinghe JM. Effect of mosquito larvaecide, Abate (Temephos) on fingerlings of *Oreochromis mossambicus* (Peters). J Nat Sci Coun Sri Lanka 1992; 20: 43-50.
- [22] Pathiratne A, Athauda P. Toxicity of chlorpyrifos and dimethoate to fingerlings of Nile tilapia (*Oreochromis niloticus*): Cholinesterase inhibition. Sri Lanka J Aquat Sci 1998; 3: 77-84.
- [23] Pathiratne A. Toxicity of fenthion (Lebaycid) to tilapia (*Oreochromis mossambicus* (Peters): Effect of survival, growth and brain acetylcholinesterase activity. J Nat Sci Coun Sri Lanka 1999; 27: 761-79.
- [24] Wijeyarathne WMDN, Pathiratne A. Acetylcholinesterase inhibition and gill lesions in *Rasbora caverii*, an indigenous fish inhabiting rice field associated water bodies in Sri Lanka. Ecotoxicology 2006; 15: 609-19.
- [25] Jayasundara VK, Pathiratne A. Effect of repeated application of fenthion as a mosquito larvicide on Nile tilapia (*Oreochromis niloticus*) inhabiting selected water canals in Sri Lanka. Bull Environ Contam Toxicol 2008; 80: 374-377.
- [26] Pathiratne A, Chandrasekera LWHU, Pathiratne KAS. Use of biomarkers in Nile tilapia (*Oreochromis niloticus*) to assess the impacts of pollution in Bolgoda Lake, an urban water body in Sri Lanka. Environ Monit Assess 2009; 156: 361-75.
- [27] Silva EIL, Davies RW. Movements of some indigenous riverine fishes in Sri Lanka. Hydrobiologia 1986; 137: 265-70.
- [28] Ranasinghe PN, Fernando GWAR, Dissanayake CB, Rupasinghe MS. Stream sediment geochemistry of the upper Mahaweli River basin of Sri Lanka-Geological and environmental significance. J Geochem Explor 2008; 99(1-3): 1-28.
- [29] Pinard MA, Gunatilleke IAUN, Wickramasinghe A, Burslem DFRP. Buffer zone restoration and development in Knuckles forest reserve, Final Project Report, Centre for Ecology and Hydrology, Banchory (CEH), University of Aberdeen, UK. 2010; pp. 45.
- [30] Bateman DS, Gresswell RE, Torgersen TE. Evaluating single-pass catch as a tool for identifying spatial pattern in fish distribution. J Freshw Ecol 2005; 20(2): 335-45.
- [31] Wikramanayake ED, Moyle PB. Ecological structure of tropical fish assemblages in wet-zone streams of Sri Lanka. J Zool Lond 1989; 218: 503-26.
- [32] Penczak T, Glowacki L. Evaluation of electrofishing efficiency in a stream under natural and regulated conditions. Aquat Living Resour 2008; 21: 329-37.
- [33] Mendis AS, Fernando CH. A guide to the freshwater fauna of Ceylon. Bull Fisheries Res Sta Sri Lanka 1962; 12: 1-160.

- [34] Pethiyagoda R, Kottelat M. A review of the barbs of the *Puntius filamentosus* group (Teleostei: Cyprinidae) of southern India and Sri Lanka. The Raffles Bull Zool 2005; 12: 127-44.
- [35] Silas EG. The Ceylonese cyprinid genus *Eustira* Günther considered a synonym of *Danio* Hamilton. Copeia 1957; 1: 61-62.
- [36] Jones S. On the breeding habits and development of a cyprinid, Danio malabaricus (Jerdon) in Ceylon. Ceylon J Sci 1938; 6: 79-89
- [37] Weliange WS, Amarasinghe US, Moreau J, Villanueva MC. Diel feeding periodicity, daily ration and relative food consumption in some fish populations in three reservoirs of Sri Lanka. Aquat Living Resour 2006; 19: 229-37.
- [38] Schiemer F, Hofer R. A contribution to the ecology of the fish fauna of the Parakrama Samudra Reservoir. In: Schiemer F. Ed. Limnology of Parakrama Samudra Reservoir, Sri Lanka. Junk Publishers, The Hague. 1983; pp. 135-54.
- [39] Schut J, De Silva SS, Kortmulder K. Habitat, associations and competition of eight *Barbus* (= *Puntius*) species (Pisces, Cyprinidae) indigenous to Sri Lanka. Neth J Zool 1984; 34(2): 159-81.
- [40] De Silva KHGM, Somarathna RMD. Food and feeding biology of the endemic carplets *Barbus cumingi* and *B. nigrofasciatus* (Osteichthyes, Cyprinidae) of Sri Lanka. Ceylon J Sci (Biol Sci) 1994; 23(1): 12-24.
- [41] Graser R, O'hUigin C, Vincek V, Meyer A, Klein J. Trans-species polymorphism of class IIMhc loci in danio fishes. Immunogenetics 1996; 44: 36-48.
- [42] Meyer A, Biermann CH, Orti G. The phylogenetic position of the zebrafish (*Danio rerio*), a model system in developmental biology: An invitation to the comparative method. Biol Sci 1993; 252(1335): 231-36.
- [43] Arunachalam M. Assemblage structure of stream fishes in the Western Ghats (India). Hydrobiologia 2000; 430: 1-30.
- [44] McClure M, McCune AR. Evidence for developmental linkage of pigment patterns with body size and shape in danios (Teleostei: Cyprinidae). Evolution 2003; 57(8): 1863-75.
- [45] IUCN Red List of Threatened Species. V. 2010.1. www.iucnredlist.org. Downloaded on 12 April 2010.
- [46] Jones S. External features in the embryonic development of a Ceylon mountain carp, *Garra ceylonensis ceylonensis* (Bleeker). Ceylon J Sci 1938; 6: 91-8.
- [47] American Public Health Association, Standard Methods for the Examination of Water and Wastewater. Eaton AD, Clescery LS, Rice EW, Greenberg AE. Eds. 21/e. American Water Works Association and Water Environment Federation, American Public Health Association, Washington, DC. 2005.
- [48] Dodds WK. Freshwater Ecology: Concepts and Environmental Applications. Academic Press. 2002; 569 p.
- [49] Adite A, Thielen RV. Ecology and fish catches in natural lakes of Benin, West Africa. Environ Biol Fishes 1995; 43: 381-91.
- [50] De Silva MPKSK, Liyanage NPP, Hettiarachi S. Intra-specific morphological plasticity in three *Puntius* species in Sri Lanka. Ruhuna J Sci 2006; 1: 82-95.
- [51] Jadhav BV, Kharat SS, Raut RN, Paingankar M, Dahanukar N. Freshwater fish fauna of Koyna River, northern Western Ghats, India. J Threatened Taxa 2011; 3(1): 1449-55.
- [52] Froese R, Pauly D. FishBase. World Wide Web electronic publication. http://www.fishbase.org, version (07/2006). [Cited 12 April 2010].
- [53] Kortmulder K. Etho-ecology of seventeen *Barbus* species (Pisces; Cyprinidae). Neth J Zool 1982; 32(2): 144-68.
- [54] Herrera AM, Dudley TL. Reduction of riparian arthropod abundance and diversity as a consequence of giant reed (*Arundo* donax) invasion. Biol Invasions 2003; 5: 167-77.
- [55] Bhat A. Diversity and composition of freshwater fishes in river systems of Central Western Ghats, India. Environ Biol Fishes 2003; 68: 25-38.
- [56] Ghosh TK, Kunwar GK, Munshi JSD. Diurnal variation in the bimodal oxygen uptake in an air-breathing catfish, *Clarias batrachus*. Japanese J Ichthyol 1990; 37(1): 56-9.
- [57] De Silva KHGM. Population ecology of the paddy field-dwelling fish *Channa gachua* (Günther) (Perciformes, Channidae) in Sri Lanka. J Fish Biol 1991; 38: 497-508.
- [58] Mirandu S, Corea C, Corea R. A fish story from a riverine in the 1st peneplane of the eastern Knuckles has implecations for biodiversity conservation. Paper presented at the International Scientific

Workshop on Riverscapes in Sri Lanka: Current Knowledge andf Future Challenges, Sri Lanka Foundation Institute, Colombo, Sri Lanka. 2008.

- [59] Costa HH. Limnology and fishery biology of the streams at Horton Plains, Sri Lanka (Ceylon). Bull Fisheries Res Sta Sri Lanka 1974; 25(1-2): 15-26.
- [60] Bond CE. Biology of Fishes, 2nd Ed. Saunders College Publishing, Florida, USA. 1996; pp. 750.
- [61] Ott GHF, Ende H-J. A new locality record for *Lepidocephalichthys Jonklaasi* (Deraniyagala 1956) (Teloeostei: Cypriniformes, Cobitoidea, Cobitidae). Zeitschrift für Fischkunde 2004; 7(1): 55-60.
- [62] Starmühlner F. Checklist and longitudinal distribution of the mesoand macrofauna of mountain streams of Sri Lanka (Ceylon). Arch Hydrobiol 1984; 101: 303-25.
- [63] Kortmulder K, Padmanathan KC, De Silva SS. Patterns of distribution and endemism in some cyprinid fishes as determined by the geomorphology of south –west Sri Lanka and south Kerala. Ichthol Explor Freshw 1990; 1: 97-112.
- [64] Stiassny MLJ, Getahun A. An overview of labeonin relationships and the phylogenetic placement of the Afro-Asian genus *Garra* Hamilton, 1922 (Teleostei: Cyprinidae), with the description of five new species of *Garra* from Ethiopia, and a key to all African species. Zool J Linnean Soc 2007; 150: 41-83.
- [65] De Silva SS, Cumaranatunga PRT, De Silva CD. Food, feeding ecology and morphological features associated with feeding of four co-occurring cyprinids. Neth J Zool 1980; 30: 54-73.
- [66] De Silva KHGM. Population dynamics and production of the rocky stream-dwelling fish *Garra ceylonensis* (Cyprinidae) in Sri Lanka. J Trop Ecol 1991; 7: 289-303.
- [67] Bhat A, Magurran AE. Does disturbance affect the structure of tropical fish assemblages? A test using null models. J Fish Biol 2007; 70: 623-29.
- [68] Lowe-McConnell RH. Fish faunas of the African Great Lakes: Origins, diversity, and vulnerability. Conserv Biol 1993; 7(3): 634-43.
- [69] Senanayake FR, Moyle PB. Conservation of freshwater fishes of Sri Lanka. Biol Conserv 1982; 22: 181-195.
- [70] De Silva SS, Abery NW, Nguyen TTT. Endemic freshwater finfish of Asia: Distribution and conservation status. Divers Distrib 2007; 13: 172-84.
- [71] Pethiyagoda R, Silva A, Maduwage K, Kariyawasam L. The Sri Lankan spiny eel, *Macrognathus pentophthalmos* (teleostei: mastacembelidae), and its enigmatic decline. Zootaxa 2008; 1931: 37-48.
- [72] Gunawickrama KBS. Intraspecific variation in morphology and sexual dimorphism in *Puntius singhala* (Teleostei: Cyprinidae). Ceylon J Sci (Biol Sci) 2008; 37(2): 167-75.
- [73] Vannote RL, Minshall GW, Cummins KW, Sedell JR, Cushing CE. The river continuum concept. Can J Fisheries Aquat Sci 1980; 37: 130-37.
- [74] Edds DR. Fish assemblage structure and environmental correlates in Nepal's Gandaki River. Copeia 1993; 1: 48-60.
- [75] Dejenie T, Asmelash T, Rousseaux S, Gebregiorgis T, Gebrekidan A, Teferi M, Nyssen, J, Deckers, J, van der Gucht K, Vyverman W, De Meester L, Declerck SAJ. Impact of the fish *Garra* on the ecology of reservoirs and the occurrence of Microcystis blooms in semi-arid tropical highlands: An experimental assessment using enclosures. Freshw Biol 2009; 54: 1605-15.
- [76] Martin-Smith KM, Laird LM. Depauperate freshwater fish communities in Sabah: the role of barriers to movement and habitat quality. J Fish Biol 1998; 53: 331-44.
- [77] Boose AB, Holt JS. Environmental effects on asexual reproduction in Arundo donax. Weed Res 1999; 39: 117-27.
- [78] Prem Kumar K, John PA. Feeding ecology of the allochthonous feeder *Rasbora daniconius* (Hamilton) (Cyprinidae-Teleostei). Int Rev Hydrobiol 2007; 72: 325-37.
- [79] Fernando CH, Shirantha RRAR, Wijeratne MJS, Kumaranatunga PRT. Tilapias and indigenous fish biodiversity in Sri Lanka. Sri Lanka J Aquat Sci 2000; 7: 1-22.
- [80] Kennard MJ, Arthington H, Pusey BJ, Harch BD. Are alien fish a reliable indicator of river health? Freshw Biol 2005; 50: 174-93.
- [81] Casatti L, Langeani F, Ferreira CP. Effects of physical habitat degradation on the stream fish assemblage structure in a pasture region. Environ Manage 2006; 38: 974-82.

44 The Open Conservation Biology Journal, 2011, Volume 5

- [82] Harris JH. The use of fish in ecological assessments. Aust J Ecol 1995; 20: 65-80.
- [83] Wijeyaratne MJS, Perera WMDSK. Trophic interrelationships among the exotic and in digenous fish co-occurring in some reservoirs in Sri Lanka. Asian Fisheries Sci 2001; 14: 333-42.
- [84] Amarasinghe US, Shirantha R, Wijeyaratne MJS. Some aspects of ecology of endemic freshwater fishes of Sri Lanka. Abstract of the Paper presented at the National Workshop on Conservation of Vertebrate Animals in Sri Lanka, 28 May 2004, Colombo, IUCN Sri Lanka and Ministry of Environment.
- [85] Dudgeon D, Smith REW. Exotic species, fisheries and conservation of freshwater biodiversity in tropical Asia: the case of the Sepik River, Papua New Guinea. Mar Freshw Ecosyst 2006; 16: 203-15.
- [86] Weyl OLF. Rapid invasion of a subtropical lake fishery in central Mozambique by Nile tilapia, *Oreochromis niloticus* (Pisces: Cichlidae). Aquat Conserv: Mar Freshw Ecosyst 1994; 18: 839-51.
- [87] Costa-Pierce BA. Rapid evolution of an established feral tilapia (*Oreochromis* spp.): the need to incorporate invasion science into regulatory structures. Biol Invasions 2003; 5: 71-84.
- [88] Esselman PC. Fish Communities and Conservation of Aquatic Landscapes in Northeastern Mesoamerica. PhD Thesis, University of Michigan, USA. 2009; pp. 120.
- [89] Philippart J-C, Ruwet J-C. Ecology and distribution of tilapias In: Pullin RSV, Lowe-McConnell RH. Eds. The Biology and Culture of Tilapias, ICLARM Conference Proceedings 7, International Center for Living Aquatic Resources Management, Manila, Philippines. 1982; 15-59.

Revised: October 27, 2011

Accepted: October 28, 2011

© Sumith et al.; Licensee Bentham Open.

This is an open access article licensed under the terms of the Creative Commons Attribution Non-Commercial License (http://creativecommons.org/licenses/by-nc/3.0/) which permits unrestricted, non-commercial use, distribution and reproduction in any medium, provided the work is properly cited.

- [90] Wijesekara RGS, Yakupitiyage A. Ornamental fish industry in Sri Lanka: present status and future trends. Aquarium Sci Conserv 2001; 3: 241-52.
- [91] Goren M, Galil BS. A review of changes in fish assemblages of Levantine inland and marine ecosystems following the introduction of non-native fishes. J Appl Ichthyol 2005; 21: 364-70.
- [92] Orrego R, Adams SM, Barra R, Chiang G, Gavilan JF. Patterns of fish community composition along a river affected by agricultural and urban disturbance in south-central Chile. Hydrobiologia 2009; 620: 35-46.
- [93] Didier J, Kestemont P. Relationships between mesohabitats, ichthyological communities and IBI metrics adapted to a European river basin (The Meuse, Belgium). Hydrobiologia 1996; 341: 133-44.
- [94] Silva A, Maduwage K, Pethiyagoda R. A review of the genus Rasbora in Sri Lanka, with description of two new species (Teleostei: Cyprinidae). Ichthyol Explor Freshw 2010; 21(1): 27-50.
- [95] Bhat A. Patterns in the distribution of freshwater fishes in rivers of Central Western Ghats, India and their associations with environmental gradients. Hydrobiologia 2004; 529: 83-97.
- [96] Shahnawaz A, Venkateshwarlu M, Somashekar DS, Santosh K. Fish diversitywith relation to water quality of Bhadra River of Western Ghats (India). Environ Monit Assess 2010; 161(1-4): 83-91.
- [97] Shreekantha MD, Chandran S, Divakar KM, Rao GR, Gururaja KV, Ramachandra TV. Fish diversity in relation to landscape and vegetation in central Western Ghats, India. Current Sci 2007; 92(11): 1592-1603.

Received: June 28, 2011